# Bulloo, Paroo and Warrego River Catchments Local Knowledge Map

### **Regional Overview**

The Bulloo, Paroo and Warrego River catchments span a vast and remote landscape in South West Queensland. The main regional townships of Charleville, Quilpie, Thargomindah and Cunnamulla form part of an interconnected series of townships that are vital to the region. Mulga lands dominate the majority of the region, characterised by flat landscapes with strips of low lying hills. The Mulga plant is a hardy native which provides valuable fodder to livestock. In the western part of the region is Channel Country which is the hottest and driest part of Queensland and characterised by its unique landscape of intertwining creeks.



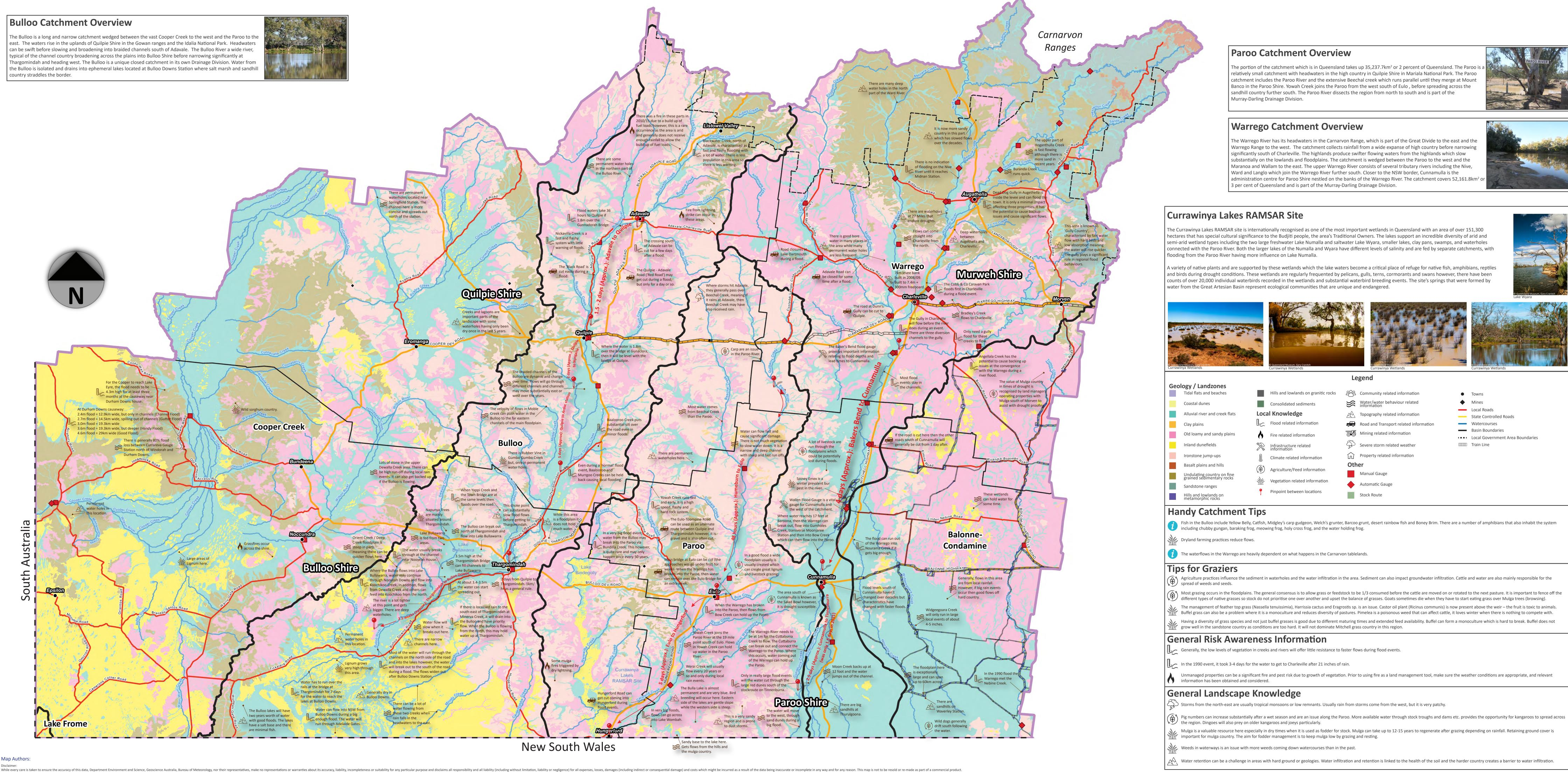
### How to use this guide:

The information below provides local knowledge on landscape characteristics and flood behaviour. This is provided for local knowledge on landscape characteristics and flood behaviour. This is provided for local knowledge on landscape characteristics. This guide has used the best available information at the time of printing. It is intended to help assess what type of flood is likely to occur and indicate expected feed volumes. You may wish to record at the time of printing. It is intended to help assess what type of flood is likely to occur and their unique characteristics. This guide has used the best available information at the time of printing. It is intended to help assess what type of flood is likely to occur and indicate expected feed volumes. You may wish to record at the time of printing at the time of printing at the time of printing at the time of printing. It is intended to help assess what type of flood is likely to occur and the time of printing at the time of p your own flooding and landscape characteristics on the map.

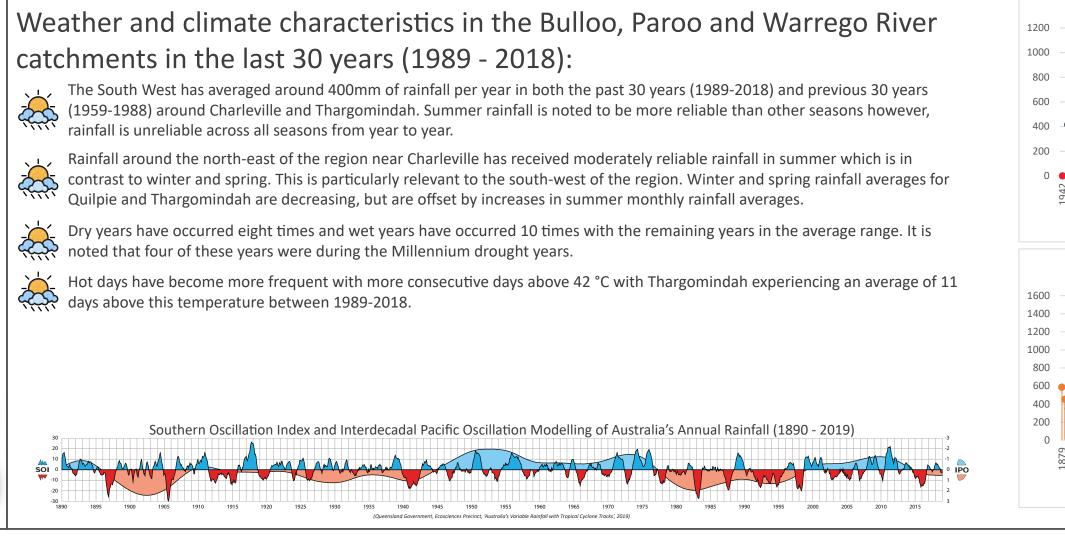
### Bulloo Catchment Overview

east. The waters rise in the uplands of Quilpie Shire in the Gowan ranges and the Idalia National Park. Headwaters can be swift before slowing and broadening into braided channels south of Adavale. The Bulloo River a wide river, typical of the channel country broadening across the plains into Bulloo Shire before narrowing significantly at Thargomindah and heading west. The Bulloo is a unique closed catchment in its own Drainage Division. Water from the Bulloo is isolated and drains into ephemeral lakes located at Bulloo Downs Station where salt marsh and sandhill country straddles the border.

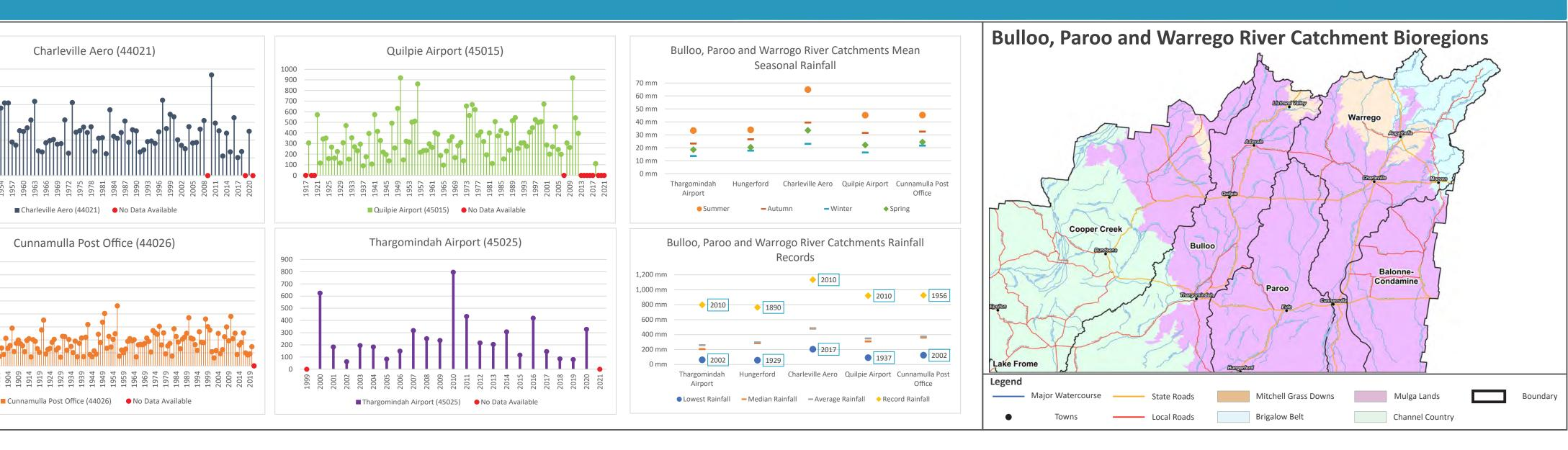




## **Climate & Rainfall**



## **Resilient Queensland Queensland Reconstruction Authority**





	Legend				
	Hills and lowlands on granitic rocks	<u> 288</u>	Community related information	•	Towns
	Consolidated sediments	≶	Water/water behaviour related information	٠	Mines
Local Knowledge			Topography related information	=	Local Roads State Controlled Roads
<u> </u>	Flood related information		Road and Transport related information		Watercourses
8	Fire related information		Mining related information		Basin Boundaries Local Government Area Boundaries
×	Infrastructure related information	E S	Severe storm related weather		Train Line
	Climate related information	ഹ	Property related information		
(*) *** *	Agriculture/Feed information Vegetation related information Pinpoint between locations	Oth	<b>er</b> Manual Gauge Automatic Gauge Stock Route		